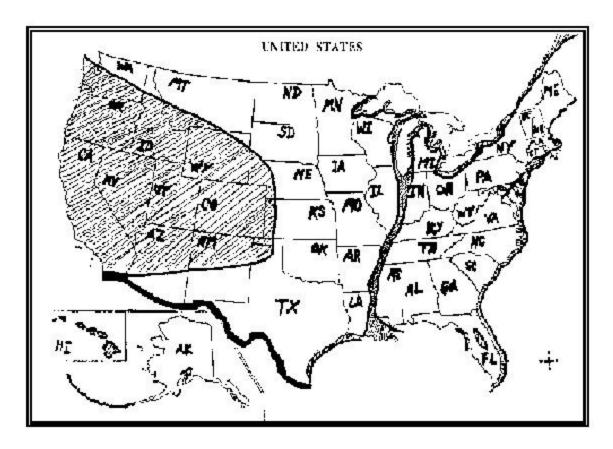
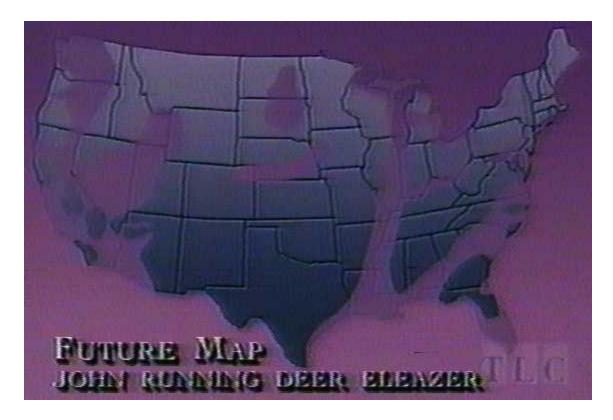
#### The Abrahamsens' Earth Change Map



This map shows the United States after the Earth Shift. Striped lines are areas underwater.

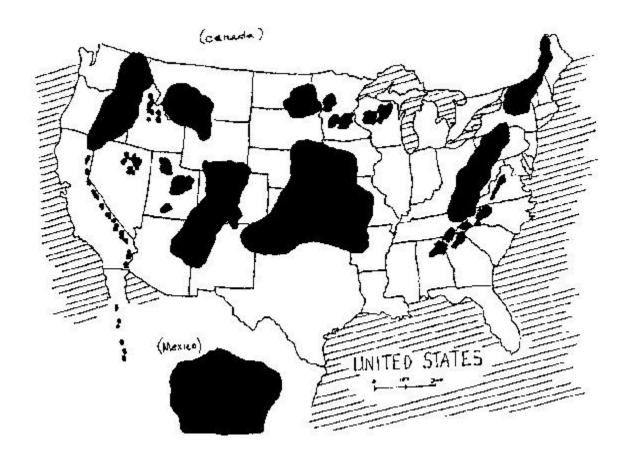
This map is in the book, *The New Earth*, by Aron and Doris Abrahamsen.

## David Running Deer Eleazer's Earth Change Map



This is how David Running Deer Eleazer sees the United States after the Earth changes.

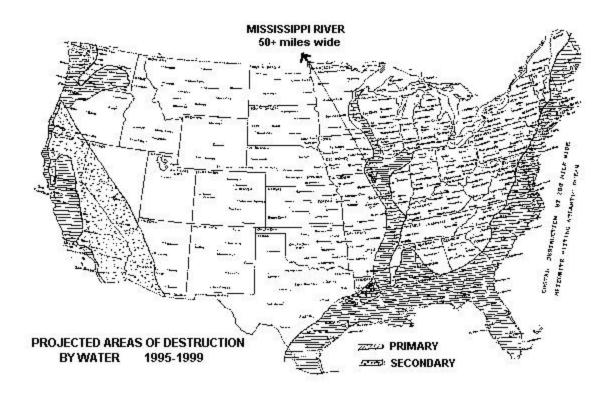
# The Nostradamus Earth Change Map (as interpreted by Dolores Cannon)



This map shows the United States after the Earth Shift. Striped lines are existing large water masses, while white areas are existing land. Black areas are remaining land that will be above water after the Earth Shift.

This map is in the book, *Conversations with Nostradamus (vol. 2)*, by Dolores Cannon. Note that this is a "wort case scenario" map. Earth change could be less extreme.

#### Ashton Pitre's Earth Change Map



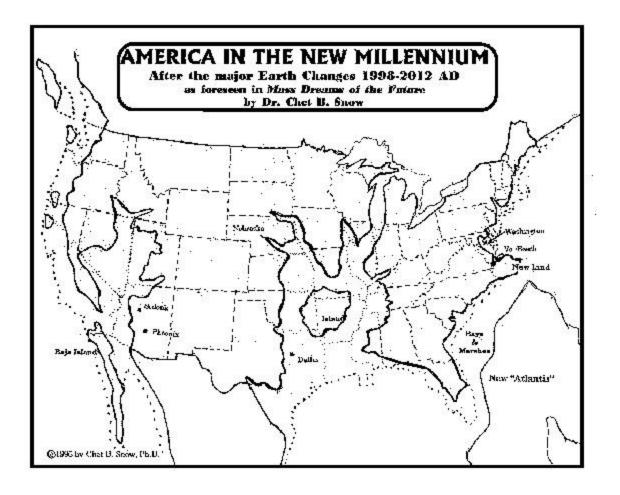
This is how Ashton Pitre, of Marble Falls, Texas, sees the United States after the Earth changes. It shows "Primary" and "Secondary" destruction caused by water between the years of 1995-1999.

### Gordon Michael Scallion's Earth Change Map



This is how Gordon Michael Scallion sees the United States after the Earth changes.

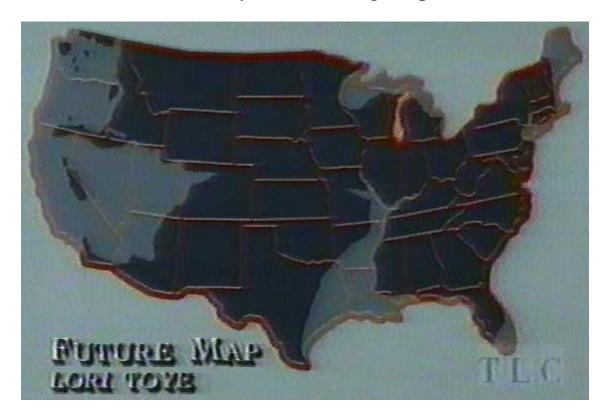
#### Dr. Chet Snow's Earth Change Map



This map shows the United States after major Earth Changes from 1998 – 2012.

This map is in the book, Mass Dreams of the Future, by Dr. Chet B. Snow.

## Lori Toye's Earth Change Map



This is how Lori Toye sees the United States after the Earth changes.